

APPENDIX C NOVEMBER 17, 2006 PUBLIC HEARING DOCUMENTATION



Page Left Intentionally Blank



[Federal Register: November 17, 2006 (Volume 71, Number 222)]
[Notices]
[Page 66945]
From the Federal Register Online via GPO Access [wais.access.gpo.gov]
[DOCID:fr17no06-51]

ENVIRONMENTAL PROTECTION AGENCY [ER-FRL-6681-2]

Environmental Impacts Statements; Notice of Availability

Responsible Agency: Office of Federal Activities, General Information (202) 564-7167 or http://www.epa.gov/compliance/nepa/. Weekly receipt of Environmental Impact Statements Filed 11/06/2006 Through 11/10/2006 Pursuant to 40 CFR 1506.9

EIS No. 20060466, Final EIS, BLM, WY, Pit 14 Coal Lease-by-Application Project, Black Butte Coal Mine, Surface Mining Operations, Federal Coal Lease Application WYW160394, Sweetwater County, WY, Wait Period Ends: 12/18/2006, Contact: Teri Deakin 307-352-0211. EIS No. 20060467, Draft EIS, FHW, CA, Interstate 5 (Santa Ana Freeway) Project, Improvement from State Route 91 in Orange County to Interstate 605 in Los Angeles County, CA, Comment Period Ends: 01/05/2007, Contact: Steve Healow 916-498-5849. EIS No. 20060468, Final EIS, NPS, CA, Sequoia and Kings Canyon National Parks, General Management Plan, Middle and South Forks of the Kings River and North Forks of the Kern River, General Management Plan, Tulare and Fresno Counties, CA, Wait Period Ends: 12/18/2006, Contact: Susan Spain 202-245-4692. EIS No. 20060469, Draft EIS, FHW, 00, U.S. 301 Project Development, Transportation Improvements from MD State Line to DE-1, South of the Chesapeake and Delaware Canal, New Castle County, DE, Comment Period Ends: 02/01/2007, Contact: Robert Kleinburd 302-734-2966. EIS No. 20060470, Final EIS, FHW, CO, I-25 Valley Highway Project, Transportation Improvement from Logan to U. S. 6, Denver County, CO, Wait Period Ends: 12/18/2006, Contact: Chris Horn 720-963-3017. EIS No. 20060471, Draft EIS, FHW, IL, Prairie Parkway Study, Transportation System Improvement between Interstate 80 (I-80) and Interstate 88 (I-88) Grundy, Kendall and Kane Counties, Il, Comment Period Ends: 01/16/2007 Contact: Matt Fuller 217-492-4625. EIS No. 20060472, Draft EIS, MMS, 00, Gulf of Mexico Outer Continental Shelf Oil and Gas Lease Sales: 2007-2012 Western Planning Area Sales 204, 207, 210, 215, and 218: Central Planning Area Sales 205, 206, 208,

213, 216, and 222, : TX, LA, MS, AL and Fl, Comment Period Ends: 01/02/ 2007, Contact: Mary Boatman 703-787-1662. EIS No. 20060473, Final EIS, FHW, MO, Interstate 29/35 Paseo Bridge Corridor, Reconstruct and Widen I-29/35, Missouri River, North Kansas City and Kansas City, Clay and Jackson Counties, MO, Wait Period Ends: 12/18/2006, Contact: Peggy Casey 573-636-7104.

Amended Notices

EIS No. 20060404, Final EIS, SFW, AK, Kodiak National Wildlife Refuge, Draft Revised Comprehensive Conservation Plan, Implementation, AK, Wait Period Ends: 12/15/2006, Contact: Mikel R. Haase 907-786-3402.

Revision of FR Notice Published on 10/06/2006: CEQ Wait Period Ending 11/06/2006 has been Extended to 12/15/2006

Dated: November 14, 2006. Robert W. Hargrove, Director, NEPA Compliance Division, Office of Federal Activities. [FR Doc. E6-19474 Filed 11-16-06; 8:45 am] BILLING CODE 6560-50-P

EPA Home | Privacy and Security Notice | Contact Us

This page was generated on Thursday, April 26, 2007

View the graphical version of this page at: <u>http://www.epa.gov/EPA-IMPACT/2006/November/Day-17/i19474.htm</u>

Logan to 6th Ave. mpact Statement (EIS)	<i>What is the Valley Highway Project?</i> The Valley Highway Project is the study of the Valley Highway (I-25) corridor between Logan Street and US 6 (6th Avenue) and elements of US 6 from I-25 to Federal Boulevard. An Environmental Impact Statement (EIS) has been prepared by the Colorado Department of Transportation (CDOT) and the Federal Highway Administration (FHWA).	¿Qué es el Proyecto del Valley Highway? El Proyecto "Valley Highway" es el estudio del tramo que va desde la Calle Logan hasta la Avenida Seis (US 6) de la I-25 y partes de la Avenida Seis (US 6) de la I-25 y partes de la Avenida Seis (US 6) de la I-25 hasta el Boulevard de Federal. Un Reporte de Impacto Medioambiental (EIS) está siendo preparado por El Departamento de Transporte de Colorado (CDOT) y por la Administración Federal de Carreteras (FHWA).	Record of Decision for Phase 1 2007 Determined Determined	Registro de Decisión – Diseño de la Fase 1 – La fecha de para la Fase 1 – La fecha de construcción 2007 – 2007 – establecida – establecida	edback on the Final EIS Preferred Alternative and project phasing are ready for public review and comment A public hearing will be held. At this hearing, the public can record verbal comments court reporter or submit written comments.	el Reporte Final de Impacto	Tanto la Alternativa Preferida para la I-25 (Valley Highway) como las fases del proyecto están listas para la revisión pública y para sus comentarios, los cuales formarán parte del EIS final. Una audiencia pública se llevará acabo. En esta audiencia pública, los habitantes pueden registrar comentarios verbales en el EIS final a través de un secretario de la corte o puede también someter sus comentarios por escrito.	Bih Ave.	6th Ave.	15 moom1 yewbeold 12 moom1 yewbeold 12 sont 13 eont 13 eont 13 eont 14 eont 14 eont 14 eont 14 eont 15 sont 16 eont 17 eont 17 eont 18 eont 19 eont 19 eont 19 eont 19 eont 19 eont 19 eont 10 eont	Alameda Ave.	S Clay Si S Aloni Si 375 S. Zuni St. 375 S. Zuni St.	W. Ada Pl.	Mississippi Ave.
25 Valley Highway. Logan to Environmental Impact St	What is the Valley Highway Project? The Valley Highway Project is the study of the Valley High (6th Avenue) and elements of US 6 from I-25 to Federal E has been prepared by the Colorado Department of Transpo (FHWA).	¿Qué es el Proyecto del Valley Highway? El Proyecto "Valley Highway" es el estudio del tramo que de la I-25 y partes de la Avenida Seis (US 6) desde la I-25 Medioambiental (EIS) está siendo preparado por El Depá Administración Federal de Carreteras (FHWA).	Public Hearing Draft EIS June 2, 2005 November 30, 2006	Audiencia pública Audiencia pública Regist Borrador EIS 2 de junio de 2005 30 de noviembre de 2006	We Need Your Feedback on the Final EIS The I-25 Valley Highway Preferred Alternative and project phasing as part of the Final EIS. A public hearing will be held. At this hearir on the Final EIS with a court reporter or submit written comments.	Necesitamos Su Retroalimentación sobre El Reporte Final de Impacto Medioambiental (EIS)	Tanto la Alternativa Preferida para la I-25 (Valley Highway) como las fases del proyecto están listas para la revisión pública y para sus comentarios, los cuales formarán parte del EIS final. Una audiencia pública se lle acabo. En esta audiencia pública, los habitantes pueden registrar comentarios verbales en el EIS final a tra de un secretario de la corte o puede también someter sus comentarios por escrito.	5:30 pm 6:30 pm	0	Drury Gymnasium 375 S. Zuni	a 5:30 pm	¿Cuándo? 30 de noviembre de 2006 6:30 pm Comentarios v		Drury Gymnasium 375 S. Zuni
		• > ₩ 0 ≥ 4		c/o Felsburg Holt & Ullevig 6300 S. Syracuse Way, Suite 600 Centennial, CO 80111	Colorado Department of Transportation	Environmental Impact Statement (EIS)	Don't miss your opportunity to make an impact! The I-25 Valley Highway - Logan to 6th Avenue - Final Environmental Impact Statement is now available! Comments accepted until December 18, 2006!	No pierda la oportunidad de crear impacto con su opinión!	¡El Reporte Final de Impacto Medioambiental (EIS) está ahora a su disposición para su consulta!	¿Cuándo?	ublica: 30 de noviembre	¿Dónde? Drury Gymnasium	375 S. Zuni 375 S. Zuni	DETAILS INSIDE DETALLES A DENTRO

para su consulta!	
When?	¿Cuándo?
Public Hearing: November 30th 5:30 pm	Audencia pu 5:30 pm
Where?	;Dónde?
Drury Gymnasium 375 S. Zuni	Drury Gymn 375 S. Zuni
DETAILS INSIDE	DETALLES /

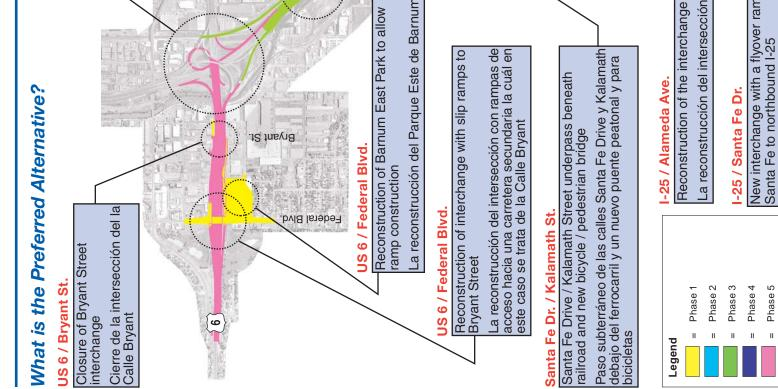
No pierda la oportunidad de crear imp

of the Final EIS? ailable at these locations for your review.	Colorado Department of Transportation Region 6 2000 S. Holly St.		Federal Highway Administration 12300 W. Dakota Avenue, Ste. 180 Lakewood, CO 80228	; En dónde puedo leer Medioambiental (EIS)? El Renorte Final de FIS e	<i>; En dónde puedo leer una copia del Reporte Final de Impacto Medioambiental (EIS)?</i> El Renorte Final de FIS está disconible para su revisión en los signientes lugares
le on the official website, www.valleyhighway.com. ease call the Valley Highway Project hotline at 720- reports are available at the CDOT, FHWA, and the tral Branch.	Denver Public Library Central Library 10 W. 14th Ave. Pkwy. Denver Public Library Ross-Broadway Branch 33 E. Bayaud Ave.	er Public Libra -Barnum Branc W. First Ave. Ver Public Libra ar Park Branch i S. Tejon St.	Denver Public Library Byers Branch 675 Santa Fe Dr. Denver Public Library Decker Branch 501 S. Logan St.	El Reporte Final ElS está ta www.valleyhighway.com. Si t del Proyecto "Valley Highwa en las oficinas de CDOT, FH	El Reporte Final ElS está tambien disponible en el sitio oficial de Internet www.valleyhighway.com. Si tiene alguna pregunta, favor de llamar a la línea de información del Proyecto "Valley Highway" al 720-489-7923. Los informes técnicos están disponibles en las oficinas de CDOT, FHWA, y en la Biblioteca Pública de Denver - Biblioteca Central.
ed Alternative? ¿Cuál es la	es la Alternativa Preferida?	erida?	What is the Phasing?	ċ	
I-25 / US 6 Ramp improvements	-25 / US 6 Ramp improvements El mejoramiento de rampas		Major transportation projec but often is the result of fur Six project phases are prop previous page:	is are typically implemented in ding limitations that preclude t osed for implementation of the	Major transportation projects are typically implemented in phases. This may be done for a number of reasons, but often is the result of funding limitations that preclude the ability to implement the entire project at one time. Six project phases are proposed for implementation of the entire Preferred Alternative as highlighted on the previous page:
	I-25 Mainline Widening of I-25 to provide a	de a		Te Interchange with Lane Con excluding Braided Ramp and excluding Braided Con	I-25/Santa Fe Interchange with Lane Continuity through Alameda, US 6/Federal Bridge and Ramps, excluding Braided Ramp and West Side US 6/Federal Ramps
6th Ave.	consistent section with 4 through- lanes plus auxiliary lanes Ensanchamiento de la I-25 para proveer una sección constante con	tnrougn- 25 para tante con	 Phase 2 1-25/Alame Phase 3 1-25 Mainlir Phase 4 Santa Fe/K 	I-25/Alameda Intercnange and Alameda Bridge I-25 Mainline Widening From Alameda to US 6 Santa Fe/Kalamath/Consolidated Main Line Re	I-25/Alameda Interchange and Alameda Bridge over South Platte Hiver I-25 Mainline Widening From Alameda to US 6 Santa Fe/Kalamath/Consolidated Main Line Railroad Grade Separation
	4 carriles, ademas del espacio de necesario para los carriles de sceleración y los carriles de	pacio es de de	Phase 5 US 6 from Phase 6 I-25/Broadv	US 6 from Federal to I-25 with Braided Ramp I-25/Broadway Interchange	amp
ard St.	St. desaceleracion at F I-25 / Broadway Reconstruction of the	the	FHWA and CDOT will issue a Rec It is the intent of CDOT and FHWA additional funds become available.	a Record of Decision (ROD) t FHWA to work toward implem ailable.	FHWA and CDOT will issue a Record of Decision (ROD) to select an initial phase (Phase 1) for implementation. It is the intent of CDOT and FHWA to work toward implementation of the Preferred Alternative in its entirety as additional funds become available.
	ns2		¿Cuáles son las fases?	S??	
uction of Barnum East Park to allow Instruction strucción del Parque Este de Barnum	Bayaud Ave.		Los proyectos de transporte extensos us razones, pero a menudo es el resultado el proyecto entero en una sola fase. La s del proyecto de la Alternativa Preferida:	e extensos usualmente se imp el resultado de restricciones 1 ola fase. La siguiente serie de s a Preferida:	Los proyectos de transporte extensos usualmente se implementan en fases. Esto se debe a un sin número de razones, pero a menudo es el resultado de restricciones financieras que eliminan la posibilidad de implementar el proyecto entero en una sola fase. La siguiente serie de seis fases se propone para la implementación completa del proyecto de la Alternativa Preferida:
<mark>d.</mark> nterchange with slip ramps to	Alameda Ave.		 Fase 1 La intersecc el puente y l rampas de F 	sección de la I-25 y Santa Fe con li e y las rampas de Federal, excluye de Federal	La intersección de la I-25 y Santa Fe con la continuidad del carril a través de Alameda; y la 6ª y el puente y las rampas de Federal, excluyendo la rampa "braided" y el lado oeste de la 6ª y las rampas de Federal
el intersección con rampas de arretera secundaria la cuál en le la Calle Brvant			 Fase 2 La intersecc Fase 3 Fusancham 	La intersección de I-25 y Alameda y el puente de Alameda sobr Ensanchamiento del carril de la I-25 desde Alameda hasta la 6^a	La intersección de I-25 y Alameda y el puente de Alameda sobre el Río Sur de Platte Ensanchamiento del carril de la I-25 desde Alameda hasta la 6ª
	Broadw	nloənių	0 4 I	Grado de separación de la Línea Ferrocarril de Santa Fe y Kalamath	ril de Santa Fe y Kalamath
street underpass beneath sdestrian bridge	りた		Fase 5 La 6 ² (US 6) Fase 6 La intersecc	La o" (US o) desde Federal nacia la i-25 con la rampa braided La intersección de la Interestatal I-25 y Broadway	on la rampa braided badway
es santa re urive y kalamatin Jevo puente peatonal y para	Santa Fa Dr		Después de que el Registr inicial (Fase 1) para la impl Alternativa Preferida en su	o de Decisión (ROD) haya sido ementación. La intención de C totalidad, a medida que fondo	Después de que el Registro de Decisión (ROD) haya sido publicado, FHWA y CDOT seleccionarán una fase inicial (Fase 1) para la implementación. La intención de CDOT y FHWA es la de trabajar para implementar la Alternativa Preferida en su totalidad, a medida que fondos adicionales se encuentren disponibles.
			Other ways to comment: Comments can be submitted th	other ways to comment: Comments can be submitted through the Valley Highway	Puede someter sus comentarios a través de la página
econstru		and a second	Project website at: www.valleyhighway.com or to: Mr Chris Horn	lleyhighway.com or to:	de Internet del Proyecto "Valley Highway" en www.valleyhighway.com o a través de:
I-25 / Santa Fe Dr. New interchange with a flyover ramp for northbound Santa Fe to northbound I-25 La reconstrucción del intersección con un paso a			Series Constructions Engineer Federal Highway Admininstration, C 12300 W. Dakota Ave., Suite 180 Lakewood, CO 80228 fax: (720) 963-3001	eer nstration, Colorado Division uite 180	Mr. Tony Gross Senior Project Manager Colorado Department of Transportation Region 6 2000 S. Holly St.
desnivel para el tráfico que circula sobre el norte de Santa Fe y que se desplaza hacia el norte de la I-25	0	North	Comments must be subn	submitted by December 18, 2006.	Denver, CO 80222 fax: (303) 972-9114

Where can I read a copy of the Final EIS?

The Final EIS report is available at these locations for your

The Final EIS is also available on the official website, www.valleyr If you have any questions, please call the Valley Highway Project h 489-7923. Detailed technical reports are available at the CDOT, FI Denver Public Library – Central Branch.



Broadway Viaduct and TREX (completed)

Phase 6

Phase 5

П П Ш



FOR IMMEDIATE RELEASE: November 15, 2006 Contact: Heather Halpape, Webb PR 303-796-8888 Stacey Stegman, CDOT 303-757-9362

CDOT SEEKS PUBLIC COMMENT ON FINAL ENVIRONMENTAL IMPACT STATEMENT (EIS) FOR THE I-25 VALLEY HIGHWAY PROJECT

Public Hearing to be held November 30, 2006

Denver – The Colorado Department of Transportation (CDOT) and the Federal Highway Administration (FHWA) today released for public comment the Final Environmental Impact Statement (EIS) for the I-25 Valley Highway Project. A public hearing is scheduled for Thursday, November 30, 2006. The 30-day comment period ends December 18, 2006.

The Final EIS was completed by FHWA and CDOT, in cooperation with the Federal Railroad Administration (FRA), Federal Transit Administration (FTA), Regional Transportation District (RTD), and the City and County of Denver. The I-25 Valley Highway Project includes highway reconstruction and interchange reconfiguration along I-25 from Logan Street to 6th Avenue, and along 6th Avenue from I-25 to Federal Boulevard, as well as improvements to the Santa Fe Drive/Kalamath Street/Consolidated Main Line railroad crossing. The Final EIS includes the Preferred Alternative as well as project phasing information.

"We've worked hard for the past five years to develop alternatives to replace the aging infrastructure of the old Valley Highway, update interchanges and improve safety," said Tony Gross, CDOT Valley Highway Project Manager. "After addressing all the environmental impacts and gathering input from the community, we'd like further feedback from the public to make sure we're on target with our plans. I wish to thank our neighbors for the enormous amount of time they spent helping us make good decisions throughout this process," added Gross.

The public can review the Final EIS online at www.valleyhighway.com. A hard copy is also available for public review at several locations:

Colorado Department of Transportation Region 6 2000 S. Holly St. Denver, CO

Federal Highway Administration Colorado Division 12300 W. Dakota Ave., Suite 180 Lakewood, CO

Denver Public Library Central Library 10 W. 14th Ave. Pkwy. Denver, CO

Denver Public Library Decker Branch 1501 S. Logan St. Denver Public Library Ross-Barnum Branch 3570 W. First Ave. Denver, CO

Denver Public Library Ross-Broadway Branch 33 E. Bayaud Ave. Denver, CO

Denver Public Library Athmar Park Branch 1055 S. Tejon St. Denver, CO

Denver Public Library Byers Branch 675 Santa Fe Dr.

Denver, CO

Denver, CO

The public is invited to attend the public hearing on November 30. The objective of the public hearing will be to gather citizens' input on the EIS. Those comments will be included in a Record of Decision, which is expected to be released in early 2007. Doors will open at 5:30 p.m., and there will be a presentation at 6:30 p.m., followed by a comment period. Spanish translation will be available, and children are welcome to attend. Refreshments will be provided.



I-25 Valley Highway Project

Public Hearing:

Thursday, November 30, 2006 5:30-8:00 p.m. Drury Gymnasium 375 S. Zuni



November 2006

You are invited to a public hearing for the I-25 Valley Highway Project . . .

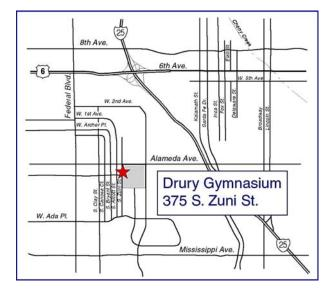
Don't miss this opportunity to make an impact on the future of I-25!

The Final Environmental Impact Statement (EIS) for the Valley Highway Project is now complete and ready for your review. The Final EIS details the Preferred Alternative and project phasing for the reconfiguration of I-25 between Logan and US 6 (6th Avenue) and elements of US 6 from I-25 to Federal Boulevard.

The Federal Highway Administration (FHWA) and the Colorado Department of Transportation (CDOT) request your comments at a public hearing on the Final EIS, which discusses the impacts and benefits of the project on your community.

- What? Valley Highway Project Final EIS Public Hearing
- When? Thursday, November 30, 2006 5:30 p.m. – Open House 6:30 p.m. – Presentation 7:00 to 8:00 p.m. – Comment
- Where? The meeting will take place at the Drury Gymnasium located at 375 S. Zuni, Denver. Parking is available in the lot at the Church of Latter Day Saints on Zuni. Additional street parking is also available.

Spanish translation will be available. Children are welcome. Refreshments will be served.



The Final EIS is available in local libraries and at the official website for the Valley Highway Project at <u>www.valleyhighway.com</u>. The Final EIS and detailed technical reports are available at CDOT, FHWA, and the Denver Public Library Central Branch. The 30-day comment period ends on December 18, 2006. If you have any questions, please call the Valley Highway Project Hotline at 720-489-7923.



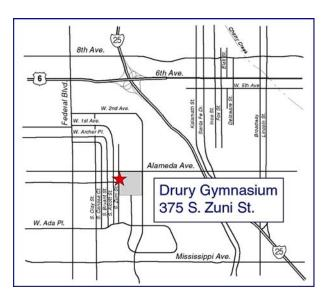
¡Le invitamos a una audiencia pública para el proyecto de la Interestatal I-25 tramo "Valley Highway"!

¡No pierda la oportunidad de crear impacto en el futuro de I-25!

El Reporte Final de Impacto Medioambiental (EIS, por sus siglas en inglés) para el Proyecto de la Interestatal I-25 tramo "Valley Highway" ha sido completado y se encuentra a su disposición para consulta. El Reporte Final EIS detalla la alternativa preferida y las fases del proyecto para la re-configuración del tramo de la Interestatal I-25 que va desde la calle Logan hasta la Avenida Seis, así como secciones de la Avenida Seis a partir de la Interestatal I-25 hasta Federal Boulevard.

La Administración Federal de Carreteras (FHWA, por sus siglas en inglés) y el Departamento de Transporte de Colorado (CDOT, por sus siglas en inglés), solicitan sus comentarios en la audiencia pública para el Reporte Final, el cual detalla las repercusiones y los beneficios de este proyecto en su comunidad.

- ¿Qué? Audiencia Pública del Reporte Final EIS para el Proyecto de Transporte "Valley Highway"
- ¿Cuándo? El jueves, 30 de noviembre de 2006 5:30 p.m. – Recepción 6:30 p.m. – Presentación 7:00–8:00 p.m. – Comentarios
- ¿En dónde? La reunión tendrá lugar en el Gimnasio Drury, ubicado en el 375 S. Zuni St. Estacionamiento disponible en la calle or en la Iglesia de los Últimos Santos, en la calle Zuni.



La reunión contará con un servicio de

traducción en español. Los niños son bienvenidos. Serviremos refrigerios.

El Reporte Final EIS está disponible para su revisión en bibliotecas locales y en el sitio oficial para el Proyecto en la dirección: <u>www.valleyhighway.com</u>. Los informes técnicos están disponibles en las oficinas de la Región 6 de CDOT, FHWA, y en la sucursal central de la Biblioteca Pública de Denver. El periodo para hacer comentarios dura 30 días y termina el 18 de diciembre de 2006. Si tiene alguna pregunta, favor de llamar a la línea de información del Proyecto de Transporte "Valley Highway": 720-489-7923.

THE Denver Newspaper Agency DENVER, CO

PUBLISHER'S AFFIDAVIT

City and County of Denver, STATE OF COLORADO, SS.

Mary Coulter

..... being of lawful age and being first duly sworn upon oath, deposes and says: Legal Advertising Reviewer

That he/she is the Of The Denver Newspaper Agency, publisher of the Denver Post and Rocky Mountain News, daily newspapers of general Circulation published and printed in whole or in part in Denver, in the County of Denver and State of Colorado, and that said newspaper was Prior to and during all the time hereinafter mentioned duly qualified For the publication of legal notices and advertisements within the Meaning of an Act of the General Assembly of the State of Colorado,

Approved April 7, 1921, as amended and approved March 30, 1923; And as amended and approved March 5, 1935, entitled "An Act Concerning Legal Notices, Advertisements and Publications and the Fees of printers and publishers thereof, and to repeal all acts and parts Of acts in conflict with the provision of this Act" and amendments Thereto:

That the notice, of which the annexed is a true copy, was published in The said newspaper to wit: (dates of publication)

16, 200U NMDU Signature

Subscribed and sworn to before me this 15 day

Of . . . November . . . A.D. 2006. Cherry LX $\rho \lambda$

Notary Public.

My commission expires Sept. 9, 2009



	I-25 Valle	ey Highway I Now Availa	Project Fina	Availabili al Environi lic Review	mental Impa	ict Statement ent	
ment of ronmenta Project i Denver, (US 6, to Drive/Ka ferred A commen	Fransporta al Impact : s a propos Colorado, I existing U alamath St Iternative t on the Fir	tion (CDOT) Statement (E al to improv mprovemen IS 6 between reet between and describe	, is pleased EIS) for the e portions of is would be n 1-25 and 1-25 and EI es phased in A and CDO	to annour Valley Hig of Interstat made to ex Federal B Isworth Av mplementa	ice the avai shway Proj le 25 (I-25) cisting I-25 t oulevard, a venue. The stion of the	ith the Colora lability of the ect. The Valle and US 6 (6th fetween Loga and to existin Final EIS iden project. Follo d of Decision	Final Envi- y Highway Avenue) in Street and g Santa Fe lifies a Pre- wing public
Written c ceived by ing to rec 2006, at th with a br ject offic	comments y FHWA or ceive verb ne Drury C ief presen ials from (oject area	on the Prefe CDOT no lat al comments ymnasium, 3 ration beginn 2DOT and F	rred Alterr er than Dec s on the Fin 375 S. Zuni S ing at 6:00 p HWA will b	ative and ember 18, al EIS will treet. For m, followe e on hand	phased im 2006 to be c be held on the hearing d by a publi to accept (de on Decemt blementation r onsidered. A p Thursday, No doors will ope c comments and for public insp	nust be re- public hear- vember 30, en at 5:30 pm ession. Pro- 1 hear con-
0 FI 0 CE 0 De 0 De 0 De 0 De	HWA Color DOT Regio Enver Publ Enver Publ Enver Publ Enver Publ Enver Publ	able for publ ado Division n 6,2000 S. Ho ic Library, C ic Library, B ic Library, R ic Library, A ic Library, A ic Library, D	, 12300 W. Do bliy St., Denv entral Libra yers Branc oss-Barnur oss-Broady thmar Park	akota Ave. /er hry: 10 W. 1 h, 675 Sant n Branch; vay Branch; (Branch; 1	, Suite 180, L 4th Ave. Pk a Fe Dr., De 3570 W. Firs h, 33 E. Bay 055 S. Tejon	akewood wy., Denver nver t Ave., Denver aud Ave., Den St., Denver	ver
Denver C able on th	entral Lib	rary. The Fir vebsite for th	al EIS and i e Valley Hig	nformatio phway Pro	n on ways to	at FHWA, CD comment ar alleyhighway at 720-489-79	e also avail- .com. If you
Chris Hou sion, 1230 Senior P	rn, Senior 10 West Da roject Ma	Operations E kota Avenue	ingineer, Fo e, Suite 180, ado Depar	ederal Hig Lakewoo	hway Admi d. Colorado	S should be ac nistration, Col 80228, or to: 1 on, Region 6,	orado Divi-

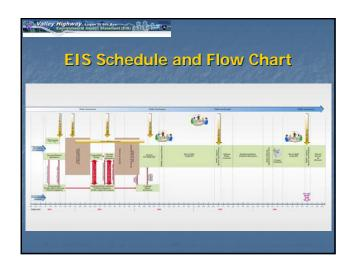
Page Left Intentionally Blank

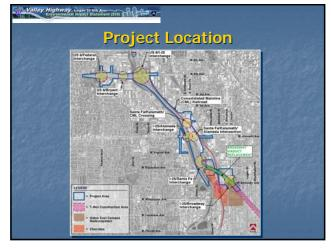
Valley Highway Logenta Statement (ES)

I-25 Valley Highway Final EIS **Public Hearing** November 30, 2006

Hearing Purpose / Logistics

- Purpose of Public Hearing
 - Overview of Preferred Alternative and Phasing
 - Question and Answer
 - Opportunity to Comment
- Important Part of NEPA Process
- Comment Period ends Dec. 18, 2006
 Hearing, Website, Written Comments





arral Impact Statement (EIS)

Project Location

Valley Highway Lages 1940 Are

Project Purpose

- Provide Lane Continuity on I-25
- **Optimize Highway System Operations and** Safety
- Correct Roadway Deficiencies on I-25 and US 6
- Increase Safety and Reduce Congestion at the Railroad Crossing on Santa Fe / Kalamath
- Improve Connectivity between Transportation Modes
- Improve Bike / Pedestrian Mobility Across the Corridor

Valley Highway Lopes 1966 Ave **Optimize Highway System Operations** and Safety Existing Daily Traffic 2025 Daily Traffic tation and the second ter fangelief fan

Valley Highway, Lager State Aven

Preferred Alternative in Final EIS

Alternatives Evaluated In Draft EIS

- System Alternative 1 Maximize Use of Existing Right-of-Way

Identification of the Preferred Alternative

- Balance of Factors Considered:
 - Other transportation projects; long term vision
 Community and environmental concerns


 - Public acceptance

Refinement of Preferred Alternative Changes in response to public and agency concerns

Valley Highway, Lopes to the Area **Preferred Alternative** US 6 Diamond at Federal with Braided Ramp (from DEIS Alternative 2) 1-25 Mainline Widening (common to DEIS Alternatives 1, 2, and 3)

- I-25 / Broadway Tight Diamond (from DEIS Alternative 3)

Valley Highway Loges 1960 Are (LTS)



Valley Highway, Leger 104th Are Englanmental Employ Statement (EID)

I-25 / Alameda Interchange and Railroad Grade Separati Simulation Partial offset urban interchange
 Grade separation of Santa Fe and Kalamath from railroad along existing alignment

Valley Highway, Logar 10-64 Ave US 6 / Simulati Diamond interchange at US 6 / Federal with slip ramps Braided ramp from Federal to eastbound US 6 Closure of Bryant interchange Reconstruction of Barnum East Park

Operational Performance Comparison								
Legend = Best = Moderate = Worst	US 6 / Federal / 1-25 Area	Broadway Interchange Area	Alameda Interchange Area	Santa Fe Interchange Area	Overall Freeway Operations	Signalized Intersection Hours of Congestion	Overall Surface Street Operations	Overall Operations
No Action	•	٠	•	•	•	•	•	•
System Alternative 1	0	•	Θ	0	0	•	-	•
System Alternative 2	0	0	0	0	0	0	0	0
System Alternative 3	9	0	0	0	0	-	0	0
Preferred	0	0	•	0	0	•	0	0

	Safe	ty Co	somo	rison		
Legend = Best = Moderate = Worst	US 6 Freeway and Interchanges	1-25 Mainline Freeway	Broadway Interchange Area	Santa Fe Interchange Area	Mameda Interchange Area	Overall Safety
No Action	•	٠	•	٠	•	•
System Alternative 1	-	0	0	0	0	6
System Alternative 2	0	0	0	0	0	C
System Alternative 3	0	0	0	0	0	C
Preferred Alternative	0	0	0	0	0	С

Valley Highway Logentrent (Els)

Project Benefits

- I-25 and US 6 Improved Traffic Operations and Safety

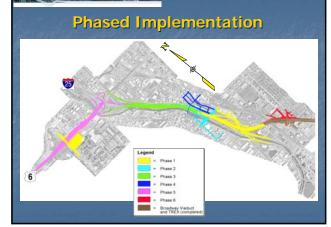
- Improved Traffic Operations and Safety
 Lane Continuity and Balance
 Improved Geometry for Mainline and Ramps
 New Bridges, Walls and Paving
 Improved Drainage System with Water Quality Enhancements
 Floodplain Improvements at US 6 over South Platte River

Local Community


- Improved Safety and Reduced Congestion at Railroad Grade Separation
 Enhanced Traffic Operations where local streets cross I-25 and US 6
 Enhanced Urban Aesthetics along highway corridor

- Improved Bicycle/Pedestrian crossings at I-25/Broadway, I-25/Alameda
 Increased Clearance under Bridges Enhances Platte River Trail

Valley Highway Logar D (d) Are Transmental Ingos (Statement (15))



Valley Highway Lagestroth Aven The The Top Stratement (Charles Control of the Con



Valley Highway, Legents 6th Aren Transforment (EIS)

Relocations and Right-of-Way (ROW)

	Alternative 1	Alternative 2	Alternative 3	Preferred Alternative
ROW Acquired (acres)	18	29	21	21
Full Properties Purchased	32	60	39	36
Partial Properties Purchased	38	28	36	33
Properties with Access Modifications	16	13	14	17
Displaced Residences	0	9	3	3
Displaced Businesses	25	51	38	30

Mitigation

- Conform to Uniform Relocation Assistance Act

Valley Highway, Lagar 194th Ave

Parks and Recreation

- Impacts
- Improved east-west connection to Platte River Trail at Alameda/ Bayaud

Mitigation



Valley Highway Legenso Stit Ave

Aesthetics and Urban Design

Impacts

- Improvements to highway landscaping, retaining walls, signage, slope and ditch paving, and concrete barriers
- Positive visual effect at Broadway by moving existing loop ramp
 Increased visibility of the Santa Fe flyover ramp
- Canyon-like effect of grade separation at Santa Fe / Kalamath and the Consolidated Mainline Railroad

Mitigation

- "Kit of Parts" developed for use in design
- Commitment to include urban design elements in final design

Bangeneratal Impact Statement (Ells)

Noise



- Impacts
- Residences that exceed noise abatement criteria
 - Alternative 1 = 66
 Alternative 2 = 52
- Preferred Alternative = 55 Noise abatement criteria exceeded at several parks and the Platte River trail
- Mitigation

Noise barriers at two locations

- Nuisance noise mitigation measures to be examined in final design

ey Highway Legents (th Are Call and Cal

Historic Preservation

Impacts

sites (structures and districts)

Mitigation

- Not needed

Note: "historic site" refers to structures (buildings, bridges, etc.) and districts either listed on or eligible for the National Register of Historic Places

Valley Highway, Logento Stit Are

South Platte River Corridor

Impacts

- Short term increase in sediment from construction
- Consolidated stormwater runoff with
 fewer outfalls
- Improved water quality due to water quality ponds

Mitigation

- Preferred Alternative avoids the river
- Water quality ponds
- Consolidated outfalls and improved outfall aesthetics



Valley Highway Lignets Statement (CIS)

Hazardous Materials / **Contaminated Sites**

Impacts

- Excavations may encounter contaminated groundwater and soil
- Asbestos in buildings

Mitigation

- Phase I initial site assessment prior to ROW acquisition
- Corridor-wide Phase II subsurface investigation prior to final design
- Heavy metal based paint and asbestos investigations as needed
- Materials Management Plan and Health and Safety Plan

<image><section-header><section-header><section-header><section-header><section-header><section-header><section-header><section-header><section-header>

Valley Highway Leges 19 6th Area

Final EIS Community Outreach and Review

- Neighborhood and Business Groups Aug. to Nov.
 - **Public Notification**
 - Bilingual Newsletter
 - News release
- Flyers distributed to local churches, schools, recreation centers, and non-profit groups
- Public Hearing Tonight
- Public and agency review period Nov. 17 to Dec. 18
- Current outreach effort builds on over 200 meetings over the last four years

Valley Highway, Logar 10 6th Aver

Next Steps

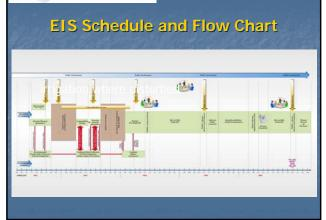
2006

 Final EIS Comment Period – Nov. 17 to Dec. 18, 2006

2007

 Record of Decision – CDOT and FHWA

Valley Highway Logas 19 6th Area



Page Left Intentionally Blank



Name / Nombre	Peter+ Lorraine A. Kornadel
Neighborhood/ Business / Vecindario/Negocio	owners 1150 W. Alaneda + 320, Sz, Lipan
Address/City/Zip / Dirección/Ciudad/Código postal	320 South Lipan St (uso WHarvard Dr
Phone/Fax / Número de teléfono/Fax	203-987-3773 Lakewood, CD 80227
Email	
Name / Nombre	Carol Mattick
Neighborhood/ Business / Vecindario/Negocio	
Address/City/Zip / Dirección/Ciudad/Código postal	143 Grovest
Phone/Fax / Número de teléfono/Fax	303-934-4933
Email	
Name / Nombre	Robert Shedd
Neighborhood/ Business / Vecindario/Negocio	West Washretm Park
Address/City/Zip / Dirección/Ciudad/Código postal	910 S. Emerson St Denver BOZO9
Phone/Fax / Número de teléfono/Fax	303,733.2815
Email	rshedd @ aol-com
Name / Nombre	OPISSY Fanganello
Neighborhood/ Business / Vecindario/Negocio	CCD
Address/City/Zip / Dirección/Ciudad/Código postal	
Phone/Fax / Número de teléfono/Fax	
Email	Crissy fangane 110 @ Ci. denver, co. US
Name / Nombre	
Neighborhood/ Business / Vecindario/Negocio	Bruchtfinterson For GRANDE (6
Address/City/Zip / Dirección/Ciudad/Código postal	201 SANTA FE DR.
Phone/Fax / Número de teléfono/Fax	
Email	BRETTAINSON

Name / Nombre	MICHAEL DAVIES
Neighborhood/ Business / Vecindario/Negocio	FLIWA
Address/City/Zip / Dirección/Ciudad/Código postal	12300 W DAKOTA AVE STE 180
Phone/Fax / Número de teléfono/Fax	720-963-3031
Email	michael. davies @ fliwa. dation
Name / Nombre	TRACY CochRAN
Neighborhood/ Business / Vecindario/Negocio	ATHMAN PARK
Address/City/Zip / Dirección/Ciudad/Código postal	680 S. CANOSA CT
Phone/Fax / Número de teléfono/Fax	303934-8838
Email	TEOCHRHIN & IDCOMM. COM
Name / Nombre	JIM FARELL
Neighborhood/ Business / Vecindario/Negocio	TAERMOTECALASC
Address/City/Zip / Dirección/Ciudad/Código postal	297 SU JANEN FE
Phone/Fax / Número de teléfono/Fax	307 698 9980 AUNE
Email	
Name / Nombre	Carol e Campbell
Neighborhood/ Business / Vecindario/Negocio	Athmar Park KA
Address/City/Zip / Dirección/Ciudad/Código postal	1597 W. Navada PI 80223
Phone/Fax / Número de teléfono/Fax	3036980161
Email	cavole campboll concast.net
Name / Nombre	Charlie Busel
Neighborhood/ Business / Vecindario/Negocio	WWPNA
Address/City/Zip / Dirección/Ciudad/Código postal	715 5. Shuna St 80209
Phone/Fax / Número de teléfono/Fax	303-722-6220
	charlie busch @ yaboo.co



Name / Nombre	
Neighborhood/ Business / Vecindario/Negocio	RTD
Address/City/Zip / Dirección/Ciudad/Código postal	1560 Brdwy. Den.
Phone/Fax / Número de teléfono/Fax	303-299-6995
Email	Stan. Szabelak @ RTP-Fastracks. com.
Name / Nombre	KARL WEISZHAAR
Neighborhood/ Business / Vecindario/Negocio	VALVERDE
Address/City/Zip / Dirección/Ciudad/Código postal	2
Phone/Fax / Número de teléfono/Fax	
Email	
Name / Nombre	CHRIS PROUD
Neighborhood/ Business / Vecindario/Negocio	
Address/City/Zip / Dirección/Ciudad/Código postal	1656 FARANKUN ST 113
Phone/Fax / Número de teléfono/Fax	3/8320762
Email	
Name / Nombre	Ecick Kostesmaki
Neighborhood/ Business / Vecindario/Negocio	VALUESDE VIACHT CLUB
Address/City/Zip / Dirección/Ciudad/Código postal	1101 W Alomeda Ave-
Phone/Fax / Número de teléfono/Fax	303-722-6940
Email	
Name / Nombre	
Neighborhood/ Business / Vecindario/Negocio	
Address/City/Zip / Dirección/Ciudad/Código postal	
Phone/Fax / Número de teléfono/Fax	
Email	

Alley Highway - Logan to 6th Ave. Environmental Impact Statement (EIS)

Name / Nombre	Craig Hart
Neighborhood/ Business / Vecindario/Negocio	Facilitator
Address/City/Zip / Dirección/Ciudad/Código postal	
Phone/Fax / Número de teléfono/Fax	
Email	hart = Craig@bah.com
Name / Nombre	Harold Steffey 11
Neighborhood/ Business / Vecindario/Negocio	
Address/City/Zip / Dirección/Ciudad/Código postal	1405 W OIrginia Ave
Phone/Fax / Número de teléfono/Fax	303 733 8430
Email	
Name / Nombre	(1574 We Cedar ave
Neighborhood/ Business / Vecindario/Negocio	Raymond & Vesta akls
Address/City/Zip / L Dirección/Ciudad/Código postal	15
Phone/Fax / Número de teléfono/Fax 30	37770260
Email	
Name / Nombre	TOM CHANEY
Neighborhood/ Business / Vecindario/Negocio	Wive Stollage of Denver
Address/City/Zip / Dirección/Ciudad/Código postal	2025 KAlamath St
Phone/Fax / Número de teléfono/Fax	303.282.1655
Email	
Name / Nombre	Thomas Elma
Neighborhood/ Business / Vecindario/Negocio	Platt Park Ema Design Inc
Address/City/Zip / Dirección/Ciudad/Código postal	1546 S. Clarkson Street Denver Bozio
Phone/Fax / Número de teléfono/Fax	303 825 6222
Email	toma emades sin com

Name / Nombre	Bob Hedgecode
Neighborhood/ Business / Vecindario/Negocio	Great American Been Store
Address/City/Zip / Dirección/Ciudad/Código postal	1333 WAlameda Ave
Phone/Fax / Número de teléfono/Fax	(303)777-7837
Email	
Name / Nombre	
Neighborhood/ Business / Vecindario/Negocio	GAME Exchange of Colorado
Address/City/Zip / Dirección/Ciudad/Código postal	2650 6th Ave S. Frontage Road Penver 80204
Phone/Fax / Número de teléfono/Fax	3032886500
Email	Chi BAbich @ GMAIL. com
Name / Nombre	SANDRAZWINGelberg
Neighborhood/ Business / Vecindario/Negocio	Vesterdays Chila)
Address/City/Zip / Dirección/Ciudad/Código postal	782 S. Lincoln St
Phone/Fax / Número de teléfono/Fax	720 933 6298
Email	
Name / Nombre	DIANNE THIEL (already on list)
Neighborhood/ Business / Vecindario/Negocio	
Address/City/Zip / Dirección/Ciudad/Código postal	
Phone/Fax / Número de teléfono/Fax	
Email	
Name / Nombre	Mike Johner
Neighborhood/ Business / Vecindario/Negocio	Eskino Ret
Address/City/Zip / Dirección/Ciudad/Código postal	1235 W Neval. Pl
Phone/Fax / Número de teléfono/Fax	303-888-6478
Email	





Name / Nombre	Steve Rudy
Neighborhood/ Business / Vecindario/Negocio	DRCOG
Address/City/Zip / Dirección/Ciudad/Código postal	
Phone/Fax / Número de teléfono/Fax	
Email	
Name / Nombre	Jim Schopps
Neighborhood/ Business / Vecindario/Negocio	The Great American Beer Store
Address/City/Zip / Dirección/Ciudad/Código postal	1333 W. Alameda Ave Den.
Phone/Fax / Número de teléfono/Fax	303 777 7837
Email	
Name / Nombre	Andrew Hornbrook
Neighborhood/ Business / Vecindario/Negocio	Denver
Address/City/Zip / Dirección/Ciudad/Código postal	960 Pennsylvania St Apt J" 80203
Phone/Fax / Número de teléfono/Fax	303/832-4434
Email	AHOVNBrook @ AUL. COM
Name / Nombre	Allynn Mendenhall
Neighborhood/ Business / Vecindario/Negocio	Design Govieshap / Consultant
Address/City/Zip / Dirección/Ciudad/Código postal	1255 Clay 50 St Denver, CX 8020 G
Phone/Fax / Número de teléfono/Fax	3/765451
Email	amendenhalle den gr norks hap. com
Name / Nombre	Misesul A 1202
Neighborhood/ Business / Vecindario/Negocio	mote 5
Address/City/Zip / Dirección/Ciudad/Código postal	1101 W Alancha per Doner co 80023
Phone/Fax / Número de teléfono/Fax	3/7789328
Email	

Name / Nombre	Carolynne Cwhite
Neighborhood/ Business / Vecindario/Negocio	on benede for The sports Authority
Address/City/Zip / Dirección/Ciudad/Código postal	410 17# St. Se 2200 Dever 80202
Phone/Fax / Número de teléfono/Fax	303 /223-1197
Email	Cwhite @ BHF - Law Com
Name / Nombre	Rick Willard
Neighborhood/ Business / Vecindario/Negocio	CDOT
Address/City/Zip / Dirección/Ciudad/Código postal	
Phone/Fax / Número de teléfono/Fax	303-757-9343
Email	
Name / Nombre	Nernon L Tomkins
Neighborhood/ Business / Vecindario/Negocio	
Address/City/Zip / Dirección/Ciudad/Código postal	2742 W 2 M Que
Phone/Fax / Número de teléfono/Fax	303 922 3639
Email	Vern Tomkins @ Yahoo . Con
Name / Nombre	KICHIAPD LOFEREN
Neighborhood/ Business / Vecindario/Negocio	United States Welding
Address/City/Zip / Dirección/Ciudad/Código postal	GOD SO. SAWTH FE DR' 80223
Phone/Fax / Número de teléfono/Fax	303,777-2475 ×1004
Email	rlotgrene uswo bling, com
Name / Nombre	LESS OUT AS
Neighborhood/ Business / Vecindario/Negocio	CITY MUD COUNTY OF DENVER
Address/City/Zip / Dirección/Ciudad/Código postal	PUBLIC WORKS
Phone/Fax / Número de teléfono/Fax	720 - 913 - 1781
Email	
Phone/Fax / Número de teléfono/Fax	

Name / Nombre	
Neighborhood/ Business / Vecindario/Negocio	David Callaghan
Address/City/Zip / Dirección/Ciudad/Código postal	516 So Lincoln St
Phone/Fax / Número de teléfono/Fax	(303)744-7308
Email	
Name / Nombre	John F Muñoz
Neighborhood/ Business / Vecindario/Negocio	Alamo Placita / DMBAC
Address/City/Zip / Dirección/Ciudad/Código postal	575 Ogden St. Denver Co 80218
Phone/Fax / Número de teléfono/Fax	303 669 4749
Email	John F Muñoz @gmail. Com
Name / Nombre	Roger Olds
Neighborhood/ Business / Vecindario/Negocio	Godsman Community
Address/City/Zip / Dirección/Ciudad/Código postal	1333 5. Eliot st.
Phone/Fax / Número de teléfono/Fax	303-934-1556
Email	rogerolds @ comast. Net
Name / Nombre	Paul Nickoley
Neighborhood/ Business / Vecindario/Negocio	Dahl of Denver
Address/City/Zip / Dirección/Ciudad/Código postal	280 S. Sauta Fe Dr., Denver, CO 80223
Phone/Fax / Número de teléfono/Fax	303 744 3423
Email	prickoley & dahl plumbing.com
Name / Nombre	
Neighborhood/ Business / Vecindario/Negocio	SALVADOR CAMARD
Address/City/Zip / Dirección/Ciudad/Código postal	
Phone/Fax / Número de teléfono/Fax	303 4779141 - 7202972299
Email	



Name / Nombre	
Neighborhood/ Business / Vecindario/Negocio	REZA YAZDI ACCOUNTING YAZDI INL
Address/City/Zip / Dirección/Ciudad/Código postal	MAT W. ALAMNDA AVE DENVER CO 80223
Phone/Fax / Número de teléfono/Fax	303-733-4014
Email	REZANYAZDI & YAHOD. COM
Name / Nombre	
Neighborhood/ Business / Vecindario/Negocio	MEHROAD ZARE ARYA MARICET
Address/City/Zip / Dirección/Ciudad/Código postal	1147 W. ALAMEDA AVE DENVER CO 80223
Phone/Fax / Número de teléfono/Fax	303-871-8000
Email	
Name / Nombre	
Neighborhood/ Business / Vecindario/Negocio	
Address/City/Zip / Dirección/Ciudad/Código postal	
Phone/Fax / Número de teléfono/Fax	
Email	
Name / Nombre	
Neighborhood/ Business / Vecindario/Negocio	
Address/City/Zip / Dirección/Ciudad/Código postal	
Phone/Fax / Número de teléfono/Fax	
Email	
Name / Nombre	
Neighborhood/ Business / Vecindario/Negocio	
Address/City/Zip / Dirección/Ciudad/Código postal	
Phone/Fax / Número de teléfono/Fax	
Email	

Page Left Intentionally Blank

I-25 Valley Highway Final EIS Public Hearing Comments – November 30, 2006

Volume I of III

1 COMMENTERS:

2 SANDRA ZWINGELBERG: My name is Sandra 3 Zwingelberg. I live at 782 South Lincoln Street. My 4 first introduction to this process actually was in 5 December of 2001 when this was called the Lincoln Street 6 Exit Project. At that time there were eight different 7 plans and four of those plans were to be taken. We went 8 through a couple of different names of this project, and 9 we are to the point now where there is a line over my 10 house. I am just curious, do you know when this process 11 ends and when a person might found out or how long a 12 person has to wait and to be kind of held hostage to 13 know what their future is? I am curious about the 14 process.

And, you know, there was supposed to be a here was supposed to be a here the pedestrian route from the front of my yard to the other beadway. I want to know where these processes here at and when I will find out.

CHARLIE BUSCH: My name is Charlie Busch. I
live at 715 South Sherman Street, Denver, Colorado
80209.

We have been working with the Valley Highway We have been working with the Valley Highway Park would like to give a big Southank you and a congratulations to both the C-DOT team

1 and to their consultants on the way that they worked 2 with us. The T-REX EIS was such a train wreck in terms 3 of public relations, and the Valley Highway EIS was just 4 110 percent better. So, again, we would like to give a 5 big thank you and congratulations to both Tony and all 6 the people who worked with him, and to thank them for 7 being inclusive in the process rather than exclusive.

8 I was concerned about houses on the block 9 between Lincoln and Broadway on Exposition, that they 10 were basically making that street a new collector road 11 and they were going to be detrimentally affecting those 12 houses without condemning them. So how are people who 13 own those houses to get their value out of their houses 14 because the value would plummet? They are not going to 15 be able to park in front of their houses. There is 16 going to be just an incredible amount of traffic going 17 on that one block with their current configuration. So 18 how are those people supposed to deal with the value of 19 their homes?

I would just hope that if this is a long would process that we could kind of do a 20 double-check on the configuration of intersections when 23 we get to that point because things might be drastically 24 different in ten years when they get funding, because 25 they are going to be doing a phased approach. Just kind

of take a quick look at the Valley Highway EIS that was done in 2007, and does that still apply to the time in which they actually start to build different sections?

DAVID CALLAGHAN: I just wanted to know about the various solutions under the circumstances. That is all.

ANDREW HORNBROOK: I live at 960 Pennsylvania Street, Apartment 7, Denver, Colorado 80203.

I asked the question near the end of the public meeting, specifically I asked about the bicycle and pedestrian bridge that will be going over I-25 at the Bayaud alignment. I am concerned that it is in one of the later phases of the project and that they may run out of money and then drop it. That was basically it.

STATE OF COLORADO)

) SS. REPORTER'S CERTIFICATE COUNTY OF DENVER)

I, Michele Koss, do hereby certify that I am a Certified Shorthand Reporter and Notary Public within the state of Colorado.

I further certify that this statement was taken in shorthand by me at the time and place herein set forth and was thereafter reduced to typewritten form, and that the foregoing constitutes a true and correct transcript.

I further certify that I am not related to, employed by, nor of counsel for any of the parties or attorneys herein, nor otherwise interested in the result of the within action.

In witness whereof, I have affixed my signature this 28th day of March, 2007.

Michele Ko

PATTERSON REPORTING & VIDEO Michele Koss Certified Shorthand Reporter and Notary Public



Page Left Intentionally Blank

I-25 Valley Highway Final EIS Public Hearing Comments – November 30, 2006 Volume II of III 1 COMMENTERS:

2 REZA YAZDI: My address is 1197 West
3 Alameda, Englewood, Colorado 80223.

My name is Reza Yazdi. I am the owner of 5 this property located at 1197 West Alameda. I bought 6 this property about almost ten years ago. I put a lot 7 of money to improve this property.

8 A couple of years ago I received some letter 9 or some brochure from the Highway Department regarding 10 that they had a plan to expand I-25, and one of the 11 plans was that my property was going to be included in 12 part of that Highway project. The last couple of years, 13 I don't know, four or five years, always I have been 14 concerned regarding when this project is going to start. 15 This situation, I cannot save my property. I cannot 16 lease it, and also I cannot do any more improvements on 17 this property.

I have a tenant, but I told him this should If have a tenant, but I told him this should If be very soon take over by the State. He is waiting. I O have my accounting practice in this property. This is a 21 good location for my clients. And I don't know what is 22 going to be the situation as far as when, and I need to 23 go look for other place, other business location.

I spent about \$100,000 to install the 25 refrigerator and cooler and other improvements in this 1 property to run this business. We need to put more 2 money out to do some more improvements in this property 3 to expand both of these two businesses. But, 4 unfortunately, because I don't know when the Highway 5 Department is going to take over this property, I 6 hesitate to invest some more money in these two 7 businesses.

8 My main concern is if the Highway Department 9 is going to take over this property, please, as soon as 10 possible give me a dateline when they are going to take 11 over. At least I have a time to go and look for other 12 location, to move this business to new location.

I have been contacted with a couple of 14 people who have been involved in this project but, 15 unfortunately, none of them have any information 16 regarding when this project is going to start. Please, 17 as soon as possible, let me know when it is going to 18 start and what is my situation.

And, also, I am ready at this moment, if the Highway Department is interested, they can come and buy my property any time as fast as possible.

22 VERNON TOMKINS: I live at 2742 West 2nd23 Avenue, Denver, Colorado 80219.

I have two major points that bothered me. 25 One is that they are planning on sending all the traffic

Electronically signed by Michele Koss (401-062-789-8491)

```
0f1893e6-4f16-42a2-a312-ad65e538b23a
```

1 out of the Bryant Street area up to Federal, across the 2 Federal bridge and then back on to 6th Avenue either 3 way, and that means an awful lot of traffic going up on 4 to Federal just to get on the ramp. And I think that 5 probably is overloading Federal, because it is already 6 pretty loaded. I don't think they planned that out too 7 well.

8 The second suggestion that I had, and to me 9 it is very important, is that they take Bryant Street 10 and go straight from 7th over to 8th Avenue, just 11 condemn the property and put in a street like it is 12 supposed to be so we can have a normal street down there 13 and that will put on the traffic on Bryant straight and 14 go on to 8th and over to I-25 and out that way, and it 15 would take the traffic problem off Federal and 6th 16 Avenue.

To me it makes sense because you are just 18 loading up Federal, to load up 6th, to load up or just 19 to get on to 25 southbound or northbound and you can do 20 it the other way by getting on 8th Avenue and take the 21 loading off of 6th and the loading off of Federal. That 22 was my two comments.

23 CAROL CAMPBELL: I live at 1597 West Nevada 24 Place, Denver. I believe what I said in November was 25 that I appreciated the leadership of Tony Gross and

Steve Bradley over the course of the last few years on the Valley Highway Project EIS. It was a nice clean system. The leadership stayed the same and was consistent and very open and not defensive once we brought things up and that was very much appreciated from the community. I felt that the outcome was beneficial for the neighborhood and the process was really good. STATE OF COLORADO)

) SS. REPORTER'S CERTIFICATE COUNTY OF DENVER)

I, Michele Koss, do hereby certify that I am a Certified Shorthand Reporter and Notary Public within the state of Colorado.

I further certify that this statement was taken in shorthand by me at the time and place herein set forth and was thereafter reduced to typewritten form, and that the foregoing constitutes a true and correct transcript.

I further certify that I am not related to, employed by, nor of counsel for any of the parties or attorneys herein, nor otherwise interested in the result of the within action.

In witness whereof, I have affixed my signature this 29th day of March, 2007.

Michele Ka

PATTERSON REPORTING & VIDEO Michele Koss Certified Shorthand Reporter and Notary Public



I-25 Valley Highway Final EIS Public Hearing Comments – November 30, 2006 Volume III of III

COMMENTERS:

LORRAINE CORNAFEL: My husband and I are the owners of the property at 1150 West Alameda, the corner of Lapan and Alameda. We have owned this property at 1150 West Alameda since 1988 and have landscaped it with grass and trees and an irrigation system to care for them. So the trees are sizeable Crabapples.

My concern is that when Alameda is widened, and our property is shown as one that will have at least a partial acquisition for that project, my worry is that I think that we will lose 10 to 15 feet of our property on Alameda, which takes the trees. I would like to have as much lead time as possible to know when the project will begin because I intend to plant the replacement trees a suitable distance from the current line to protect them for the future so that there is at least some green there. There is no green space on Alameda from the railroad tracks, which are east of I-25, all the way to Knox Court. We have the only green space in I would like to keep it as pretty as possible there. because I like it, and we have spent a good deal of money maintaining it all of these years.

My second concern is that when Alameda is widened, one of the sketches I saw showed the concrete

center median that is often installed on streets these days. If that is done on Alameda, it will be a very difficult turn for the tractor trailer rigs which can be up to 70 feet long if you include a tractor with a long wheel base plus a 53-foot trailer. Those kind of vehicles routinely use the dock space at our warehouse building which is located at 320 South Lapan which directly abuts the property we own at 1150. It is leased out to an appliance company presently for that purpose. Until recently Duffy Heavy Hauling Cranes had difficulty making the turn even as it is with the island. That company has since moved, but every business along Lapan uses tractor trailer delivery. So it is really impeded. So really I would hope someone would consider leaving those islands out for the future development of Alameda.

That is all that I have to say.